

ال المَّاتِّ الْعَامَةِ الْعَامَةِ الْعَامَةِ الْعَامَةِ الْعَامَةِ الْعَامَةِ الْعَامَةِ الْعَامَةِ الْعَامَةِ الْعَامَةُ مَا الْعَامَةُ الْعَامَةُ مَا الْعَامَةُ معاملة الما المالية الما المالية الما المالية الما المالية المالية الما المالية المالية



"Centre of excellence in Hydrology, Meteorology and Cryosphere Science and Services"

Weather Analysis and Report -

Date and time of issue: 30 April 2025, 10:00 AM The forecast is valid for 72 hours from the time of issue

Region	Forecast Point	01 May	02 May	03 May
		Thursday	Friday	Saturday
Northern	Gasa	Cloudy with light rain	Mostly cloudy with light rain	Mostly cloudy with light rain
North-Eastern	Lhuentse, Tashi Yangtse	Cloudy with light rain	Mostly cloudy with light rain	Mostly cloudy with light rain
Central	Trongsa, Bumthang	Cloudy with light rain	Mostly cloudy with light rain	Mostly cloudy with light rain
Western	Наа	Cloudy with light rain	Mostly cloudy with light rain	Mostly cloudy with light rain
	Paro, Thimphu	Mostly cloudy with light rain	Mostly cloudy with light rain	Mostly cloudy with light rain
	Punakha, Wangdue Phodrang	Mostly cloudy with light rain	Mostly cloudy with light rain	Mostly cloudy with light rain
South-Western	Phuentsholing	Mostly cloudy	Mostly cloudy	Mostly cloudy with light rain
	Samtse	Mostly cloudy with light rain	Mostly cloudy with light rain	Mostly cloudy with light rain
	Sarpang	Mostly cloudy	Mostly cloudy	Mostly cloudy with light rain and thunderstorm
	Dagana, Tsirang	Mostly cloudy with light rain	Mostly cloudy with light rain	Mostly cloudy with light rain and thunderstorm
South-Eastern	Zhemgang	Mostly cloudy with light rain	Mostly cloudy with light rain	Mostly cloudy with light rain
	Mongar	Mostly cloudy with light rain	Mostly cloudy with light rain	Mostly cloudy with light rain and thunderstorm
	Tashigang	Cloudy with light rain	Mostly cloudy with light rain	Mostly cloudy with light rain
	Pema Gatshel	Mostly cloudy with light rain	Mostly cloudy with light rain	Mostly cloudy with light rain and thunderstorm
	Samdrup Jongkhar	Mostly cloudy	Mostly cloudy	Mostly cloudy and thunderstorm



ا ﷺ الله المحافظة ا محافظة المحافظة المحافظ

"Centre of excellence in Hydrology, Meteorology and Cryosphere Science and Services"



Weather Observation and Analysis

1. Meteorological Observing Stations	Yesterday, stations across the country observed mostly cloudy to cloudy weather with light rain. The highest rainfall recorded was 19.4 mm at Babesa meteorological station under Thimphu dzongkhag during the last 24 hours.		
2 Surface Charts	The surface Chart shows low pressure system towards southern parts over the country and Northeast of Bay of Bengal.		
2. Satellite Images	The satellite picture shows scattered low clouds over the country.		
3. Indian Meteorological	 30th April - 03rd May 2025: Thunderstorms with gusty winds very likely at isolated places over West Bengal & Sikkim, Assam & Meghalaya 30th April -01st May 2025: Thunderstorms & Lightning likely at isolated places over Arunachal Pradesh 30th April 2025: Heavy rain very likely at isolated places over Assam & Meghalaya 		



ا ﷺ شَائَدَ اللَّاحِينَ الْحَالَ الْحَالَ الْحَالَ الْحَالَ الْحَالَ الْحَالَ الْحَالَ الْحَالَ الْحَالَ الْحَال NATIONAL CENTRE FOR HYDROLOGY AND METEOROLOGY THIMPHU: BHUTAN



"Centre of excellence in Hydrology, Meteorology and Cryosphere Science and Services"

Department (IMD)

Weather Research and Forecasting

Precipitation: Mostly cloudy to cloudy weather with light rain is expected over the country during the next 3 days.

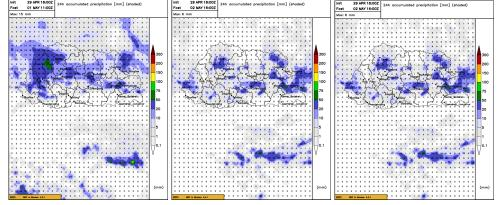


Figure: 24-hour total precipitation dated at 18 UTC, 29th April 2025

Wind : No severe gusty wind likely over the isolated places of the country during the next 3 days.

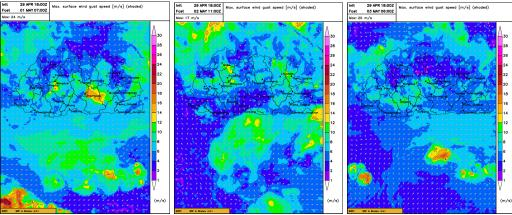


Figure: Wind Gust updated at 18 UTC, 29th April 2025

Thunderstorms: Thunderstorms likely over the isolated places of the country during the next 3 days.



ال المَّامَّ مَعْتَكَمَا مَعْتَكَمَا مَعْتَكَمَا مَعْتَكَمَا مَعْتَكَمَا مَعْتَكَمَا مَعْتَكُمَ عَلَيْكُمْ مُعْتَكَما مُعْتَكُما مُعْتَعُا مُعْتَكُما مُ



"Centre of excellence in Hydrology, Meteorology and Cryosphere Science and Services"

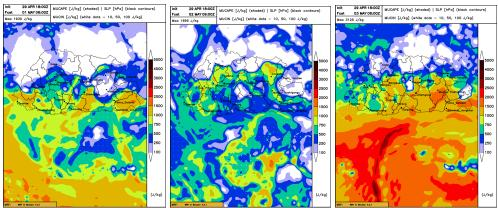


Figure: Mucape updated at 18 UTC, 29th April 2025