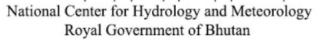


# मुलार्ल्स्याकुर्प्यर्भराज्याम्बर्धाम्बर्धाः मिलार्थराकुः च





Date: 16th August 2021

NCHM/NWFWC/Weather Reports/2021-22/09

### **WEATHER INFORMATION REPORT**

		Information:	
1	Type of extreme weather:	Heavy rainfall.	
2	Date:	11th August 2021 - 14th August 2021.	
3	Location:	Isolated places of southern, eastern and northern parts of the country.	
4	Cause:	Shift of eastern end of monsoon trough towards the Himalaya foothills.	

### 24 hours accumulated rainfall recorded at class A stations:

	Date	Rainfall observed	Location	Impacts reported
a)	11 August 2021	Extremely heavy rain	Bhur (194.5 mm)	Roadblocks at Sarpang dzongkhag.
		Very heavy rain	Sipsu (71.4 mm) Phuentsholing (122.6 mm)	
		Heavy rain	Gasa (42.8 mm) Tsirang (36.0 mm) Zhemgang (32.5 mm)	
b)	12 August 2021	Heavy rain	Gelephu (32.2 mm)	<ol> <li>Flash floods damaged a temporary bailey bridge near the domestic airport in Gelephu at around 5 am in the morning.</li> <li>Roadblocks at Sarpang &amp; Gyelposhing- Nganglam Highway.</li> </ol>
c)	13 August 2021	Extremely heavy rain	Gelephu (191.4 mm)	Roadblocks at Sarpang,     Samdrup Jonkhar, Pemagatshel     & Tashigang.
		Very heavy	Pemagatshel (97.2 mm)	



# मिलाल्रस्थाक्रिस्स्र मित्रस्य विश्वास्य विश्वास्य विश्वास्य



## National Center for Hydrology and Meteorology Royal Government of Bhutan

		rain	Phuentsholing (136.5 mm)	
		Heavy rain	Kanglung (35.4 mm) Deothang (56.0 mm) Samtse (40.8 mm)	
d)	14 August 2021	Very heavy rain	Gelephu (90.2 mm) Samtse (92.2 mm) Phuentsholing (78.6 mm)	<ol> <li>Roadblocks at Phuentsholing, Samdrup Jongkhar &amp; Gelephu.</li> <li>Risky road conditions due to falling boulders at Zhemgang.</li> </ol>
		Heavy rain	Deothang (54.8 mm)	

Rainfall Information: 24 hours accumulated rainfall from Class A station of 20

Dzongkhags.

Source of the Impacts: BBS, Kuensel and Department of Road (DoR).

Relevant information and pictures in Annexure I.



# मुलार्ल्स्याक्र्र्नध्राप्तान्याम्बर्धाम्बर्धाः मान्यान्या

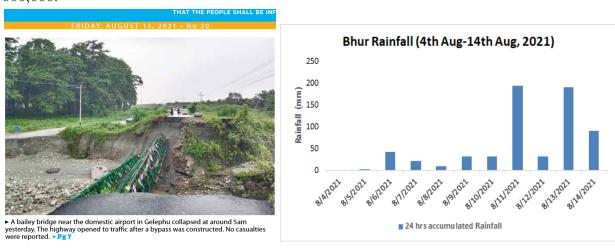
National Center for Hydrology and Meteorology Royal Government of Bhutan



#### **Annexure I:**

### 1) Flash flood at Gelephu

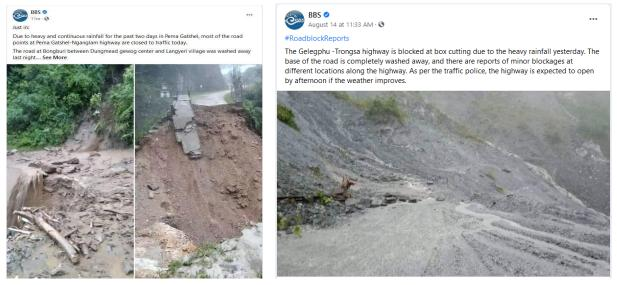
A flash flood triggered by incessant rainfall (from 5th August to 12th august) damaged a temporary bailey bridge near the domestic airport in Gelephu at around 5 am in the morning of 12th august. Gelephu recorded extremely heavy rainfall of 194.5 mm on 11th August, 2021. The flood also damaged the protection wall. The estimated cost of damage is reported around Nu 600,000.



Information & Image source: Kuensel

#### 2) Roadblocks

Few roadblocks were reported in the southern, central and eastern parts of the country.



Heavy rain swept down Bongburi Road(Left) & Road block at Gelephu-Trongsa highway. (Image source: BBS)